


TIME: 11.00AM - 6.00PM (CLOSED TUESDAY) ADMISSION: RM95 ADULT / RM88 CHILD (MALAYSIA) RM127 ADULT / RM95 CHILD (FOREIGNER)

LOST WORLD OF TAMBUN

TIME: 6.00PM - 11.00PM GPS: 4.62539, 101.15457 THE ONLY THEME PARK IN SOUTH EAST ASIA WITH NATURAL HOT SPRINGS COUPLED WITH AN ARRAY OF ATTRACTIONS SUCH AS PETTING ZOO, HAND-ON TIN MINING, INDULGE AT THE CRYSTAL SPA, SAVOUR LOCAL FOOD AT THE IPOH STREET FOOD COURT. SPLASHES OF WATER-INFUSED FUN!

KEK LOOK TONG



TIME: 8.00AM - 5.00PM (DAILY) GPS: 4.55806, 101,12913 KEK LOOK TONG WAS BUILT IN 1970'S AND ALSO KNOWN AS "CAVE OF GREAT HAPPINESS". THE CAVE IS LOCATED AT THE VICINITY OF GUNUNG RAPAT, 5 KILOMETRES SOUTH OF IPOH. THIS TEMPLE IS SET IN A HUGE CAVE AND ONE OF THE MOST VISITED TEMPLE IN PERAK. YOU CAN STROLL AROUND IN THE CAVE DOME OR YOU CAN WALK AROUND ITS PEACEFUL SURROUNDINGS. THERE ARE COLLECTIONS OF BRONZE STATUESOF BUDDHA INSIDE AND INTERESTINGLY, YOU ARE ABLE TO WALK THROUGH THE CAVE DOME LEADING TO THE ENCHANTED GARDEN ON THE OTHER

KLEDANG SAIONG ECO FOREST




TIME: 7.00AM - 6.00PM (DAILY)
ADMISSION: ADULT - RM2, BELOW 18 - RM1, SENIOR GPS: 4.68693, 101,06787

KLEDANG SAIONG PERMANENT FOREST RESERVE WHICH IS 5 KM AWAY FROM THE CITY CENTRE. **ACTIVITIES HERE INCLUDE CYCLING, CAMPING** FISHING, FISH SPA, PICNIC AND BBQ. A NOTABLE ATTRACTION AT THE FOREST RESERVE IS THE 1,058M GUNUNG PENINJAU, WHERE A BREATHTAKING VIEW



BOAT TICKETS: RM5 GPS: 4.620475702387272, 101.08620834407289

A TIN MINING SITES AS EARLY AS 1880, VISITOR CAN VIEW THE TALLEST MAN-MADE WATERFALL IN MALAYSIA AT ITS ENTRACE. BESIDES ADMIRING THE LIMESTONE BEAUTY, VISITORS CAN TAKE A BOAT RIDE ACROSS THE LAKE WHERE THE RUMAH PERAK IS IN EXHIBIT. ALSO LOCATED HERE IS THE PAVILION PETTING ZOO. A GREAT RECREATION PLACE FOR



TIME: 9.00AM - 6.00PM GPS: 4.558611, 101,120278 TASIK CERMIN IS A HIDDEN GEM IN IPOH THAT YOU SHOULD TOTALLY EXPLORE. LITERALLY TRANSLATED AS "MIRROR LAKE", TASIK CERMIN IS TUCKED IN BETWEEN THE MANY LIMESTONE KARST FORMATIONS
THAT ARE SNYNONYMOUS WITH THE CITY THAT IS IPOH IN PERAK, MALAYSIA. RIGHT BY THE LAKE YOU CAN FIND A STEEL PALTEDRM BILLT TO ENJOY THE SCENERY AT THE LAKE. VISITORS CAN JUST SIT DOWN CLOSE THEIR EYES AND LISTEN TO THE SOUNDS OF NATURE. MAKING IT A PERFECT SANCTUM

MEMORY LANE



TIME: 7.00AM - 1.00PM (SUNDAY MORNING ONLY) ADMISSION: FREE GPS: 4.84909, 100.73157 TAKE A WALK TO JALAN HORLEY ON SUNDAY MORNINGS IF YOU ARE IN IPOH TOWN. THE STREET IS ALSO CALLED "MEMORY LANE". "LOKEN" OR "PASAR KARAT" (RUSTIC MARKET) BY LOCALS.THIS IS AN OPEN-AIR FLEA MARKET THAT HAPPENING EVERY SUNDAY MORNING. THE FLEA MARKET HERE IS A PLACE TO EXPLORE HIDDEN GEMS, RARE AND SECOND Hand Items. Who knows you might find rare ANTIQUES AND COLLECTIBLES WITH CHEAP PRICES!

TIME 8 ODAM - 1 ODPM (EVERY SATURDAY ADMISSION: FREE GPS: 4.5969, 101.07668 LORONG SENI@LORONG PANGLIMA IS A LANE DEDICATED TO CRAFTSMANSHIPS, ARTS AND MUSIC INITIATED BY IPOH CITY COUNCIL AND WAS OFFICIALLY LAUNCHED ON 23RD JULY 2022. IT SHOWCASES LOCAL TRADERS SELLING TRADITIONAL CRAFTS, MERCHANDISE, SOUVENIRS, CLOTHES, FOOD AND MUSICAL INSTRUMENTS. ITS LOCATION IS AN EXTENSION FROM THE CONCUBINE LANE TOWARDS BIRCH TOWER AND IS ONLY AVAILABLE EVERY SATURDAY FROM 8.00AM-1.00PM.

LIGHT & SOUND@IPOH PADANG



TIME: 9.00AM - 10.00PM (FRIDAY-SUNDAY) GPS: 4.59879, 101,07701 A FACADE WALL REPLICATED OF THE OLD OCBC BANK BUILDING WITH VISUAL AND AUDIO DISPLAY PROJECTED ON THE BUILDING FACADE USING THE PROJECTION MAPPING CONCEPT. IPOH PADANG IS ALIVE WITH COLOURFUL AND EYE-CATCHING RAYS OF BRIGHT LIGHT AT NIGHT. ITS FEATURE PERAK'S HISTORY AND CHILTURE AMONG THEM ARE THE EVERGREEN KAMPUNG BOY CARTOONS BY DATO' LAT. BRING YOUR FAMILY AND FRIENDS HERE TO WATCH THE LIGHT AND SOUND@IPOH PADANG AND STROLL AROUND THE FIELD.




TIME: 7.00PM - 1.00AM ADMISSION: FREE GPS: 4.82511, 100.94736 GERBANG MALAM IPOH IS A POPULAR LATE NIGHT OR UPTOWN MARKET IN THE CITY. IT BECOMES AN INTERESTING DESTINATION TO VISIT AT NIGHT FOR VISITORS ON VACATION IN IPOH. IF YOU COME DURING THE SCHOOL HOLIDAYS, THE ATMOSPHERE IS QUITE LIVELY WITH VISITORS COMING FROM ALL OVER THE PLACE. LIKE MOST OTHER UPTOWNS, THE STALLS HERE SELL ITEMS SUCH AS CLOTHES, SHOES, HATS, STALLS OPEN OVER 350 METERS ON JALAN DATO'

GEOLOGY MUSEUM

TIME: 9 OOAM - 4 30PM (CLOSED SATURDAY -SUNDAY) GPS: 4.596806, 101.119861

A CENTRE OF LEARNING AND EDUCATION FOR GEOLOGY AND GEOSCIENCE, IN ADDITION TO UNIQUE COLLECTION SUCH AS FOSSILS, ROCKS, MINERALS AND PRECIOUS GEMSTONES.

CONCUBINE LANE



GPS: 4.59879, 101.07701
AS THE NAME SUGGESTS, A FAMOUS TYCOON GIFTED THIS LANE TO ONE OF HIS CONCUBINES OVER A HUNDRED YERAS AGO. WHILE THE AREA USED TO BE RIFE WITH VICES, TODAY IT IS TEEMING WITH FAMOUS IPOH EATERIES AND COFFEE SHOPS, COOL CAFES, AND DESSERT HOUSES, AS WELL AS SOUVENIR
AND LOCAL MERCHANDISE SHOPS. ITS HAS ALSO BEEN GIVEN A MODERN MAKEOVER BY STREET ARTISTS WHILE ITS AUTHENTICS FACADE IS PRESERVED. THERE ARE THREE CONCUBINE LANES IN



ADMISSION: FREE GPS: 4.5967667721973475, 101.0760661243113

THE BIRCH MEMORIAL CLOCK TOWER WAS BUILT IN 1909 AS A MEMORIAL TO J.W.W BIRCH, THE FIRST BRITISH RESIDENT OF PERAK. BIRCH WAS ASSASSINATED IN PASIR SALAK IN 1875.



IPOH

City Map

